PERTH - ADELAIDE ADVENTURE

# THE NULLARBOR



Australia's Great Road Journey > Perth - Golden Outback - The Nullarbor - Eyre Peninsula - Adelaide

















## **CONTENTS**







## **GET MORE OUT OF THIS GUIDE**

Look out for these interactive icons

Map North

Journey Highlights

Map North East

Visitor Services

Map East

Town Information

Map South East

Information

Map South

Nullarbor Links

Gallery

Map West

Rest Stop

Map North West

Toilets

Overview Map

Public Phone

Back to map

Drinking Water

MAP Go to map

Hospital

Legend

Pai

Parking Bay

## **CONTENTS**

Traveller's Information

Outback Travel

Overview Map

- Perth to Adelaide

Map 1 Perth/Kalgoorlie

Map 2 Perth/Albany

Map 3 Kalgoorlie/Boulder/ Noresman/Balladonia

Map 4 Esperance

Map 5 Caiguna/Cocklebiddy

Map 6 Madura/Eucla

Map 7 WA/SA Border Village/ Nullarbor Hotel Motel

Map 8 Yalata/Penong

Map 9 Ceduna/Port Augusta

Map 10 Port Lincoln/Adelaide

Visitor Services

- Western Australia

- South Australia

Journey Highlights

- Western Australia

- South Australia

Western Australia - Town by Town

South Australia - Town by Town

Golden Quest Discovery Trail

Eyre Peninsula Culinary Adventure

Advertisments

Acknowledgements

# TRAVELLER'S INFORMATION

## **Air Access**

The cities of Adelaide and Perth are serviced by a number of international, national and regional airlines. There are a variety of options for flights to the Eyre Peninsula and other regional destinations in South Australia and also to Kalgoorlie and Esperance in Western Australia. For further information contact your travel agent.

## **Car Rental**

Cars and camper vans are available for hire in all major cities and many regional centres. One-way rentals are allowed between Adelaide and Perth across the Nullarbor, but may be subject to repositioning fees and other conditions. An overseas visitor may drive in Australia if they hold a valid overseas driver's licence, provided they are licensed for the class of vehicle they will be driving. Note that driver's licences must be carried at all times when driving.

Always check local road conditions prior to commencing your journey. The Emergency Services national phone number is 000 in Australia, however if using a digital mobile phone dial the international standard emergency number of 112.

## **Rail Access**

Great Southern Railway's Indian Pacific rail services this region of Australia. It offers travel between Sydney, Adelaide and Perth. Travellers crossing the Nullarbor have the option of taking their car with them on the train, allowing for a return journey by road, or vice versa. For timetables and further information visit www.gsr.com.au.

## **Accommodation**

During your journey your accommodation options range from hotels, motels, cabin parks, caravan parks, homestays and roadhouses. It is recommended where possible to pre-plan your holiday and book in advance to ensure you get the accommodation suited to your needs.

## **Clothing**

Temperatures are quite variable in Australia so it is recommended to pack comfortable and practical clothing, something warm for nights and lighter clothes for the days. Be sure to bring your hat, sunglasses, sunscreen, insect repellent, swim clothes and towel.

## **South Australian Marine Parks**

Enjoy fishing in our marine parks. Find out where you can fish:

www.environment.sa.gov.au/marineparks/find-a-park

## **Climate**

The weather on your journey from Adelaide to Perth can vary considerably depending on the time of year you travel. Below is a rough guide of average temperatures.

Average Max	Summer	Winter
South Australia (coastal)	28°C	15°C
The Nullarbor	40°C	25°C
South Western Australia	30°C	18°C

# **OUTBACK TRAVEL**

## **Outback Travel**

Off the main roads

- Inform family or friends of your travel plans and intended route.
- Check road conditions through road reports, road transport, police stations and locals.
- Carry comprehensive maps.
- Drive at a reduced speed on unsealed roads.
- Carry extra spare tyres and tools.
- Obey road closure signs.
- Hire emergency communication equipment e.g. satellite phones.
- Note that mobile phones have limited coverage across the Nullarbor.
- Report road conditions to locals if you have arrived from a location that is "off the beaten track".

## **Mechanical Tips**

- Service your vehicle before the journey. Tell the mechanic you are leaving on a long road trip. Carry spare spark plugs and fuses.
- Check radiator and hoses. Flush radiator and carry spare hoses.
- Check fuel and temperature gauges are working.
- Check fan belt for tension and cracking. Carry a spare.
- Check tyres, including spare(s), for wear, tread and inflation.
- Tools: include wheel brace, jack, torch, jumper leads, tow rope.

## **AAA**

Automobile Association of Australia National Emergency Breakdown Service, Telephone 13 11 11.

## **Cyclists**

- Take care heavy vehicles use this highway.
- Wear bright clothing and use correct lighting.
- Check road and weather conditions.
- Carry sufficient water and spare parts.
- If possible stay off the roads at night and during bad weather.
- Check with Bicycle SA for further advice phone 08 8232 2644 or visit www.bikesa.asn.au.

## **More Information**

- "Outback Travel Advice" from the RAA or visit www.raa.net.
- '4WD Tracks & Repeater Towers' visit www.southaustralia.com.
- Mobile phone coverage (Next G only) is available over most of the Eyre Peninsula and within approximately 20kms either side of Roadhouses across the Nullarbor.

The Publisher of this brochure and its Agents have taken all reasonable efforts to ensure the accuracy of the material contained within this publication. However, no responsibility or liability will be accepted by the Publisher (and its Agents) for any loss, damage or misadventure which may result from any inaccuracy or omission, or from the use of the material contained therein. All rights reserved. No part of this publication may be reproduced, stored in a retrieval system, or transmitted in any form or by any means electronic, mechanical, photocopying, recording or otherwise, without the prior written permission of the publishers:

RDAWEP, 89 Liverpool Street, Port Lincoln SA 5606. Phone (08) 8682 6588

Fax (08) 8682 5081 www.exploreeyrepeninsula.com.au



**FULL MAP** 



**LEGEND** 

## **OVERVIEW MAP**



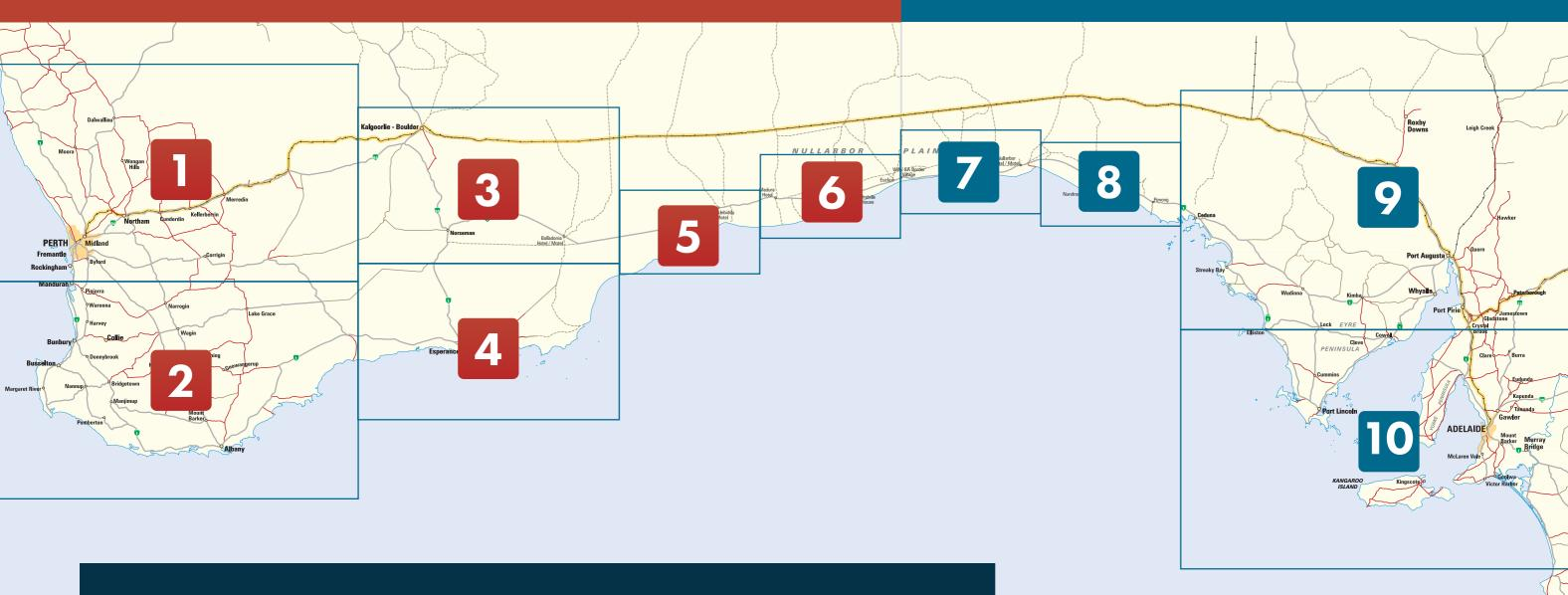


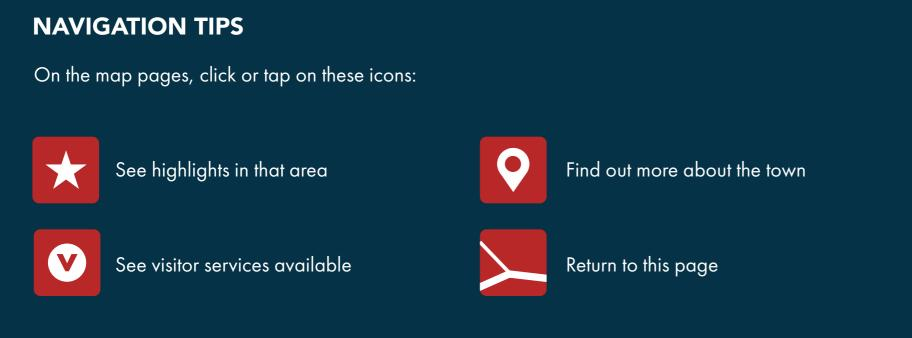


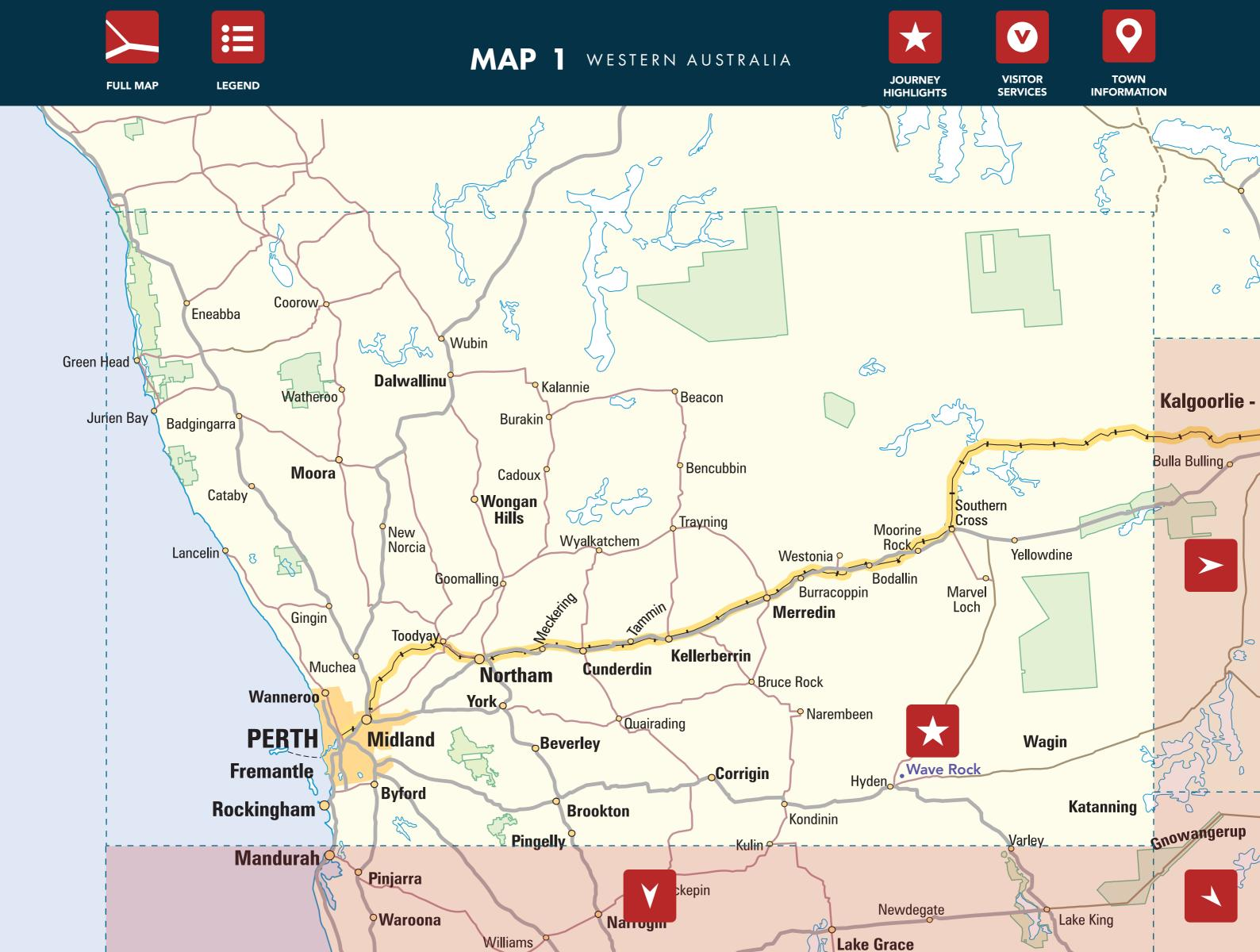
JOURNEY HIGHLIGHTS

WESTERN AUSTRALIA

## SOUTH AUSTRALIA











**LEGEND** 

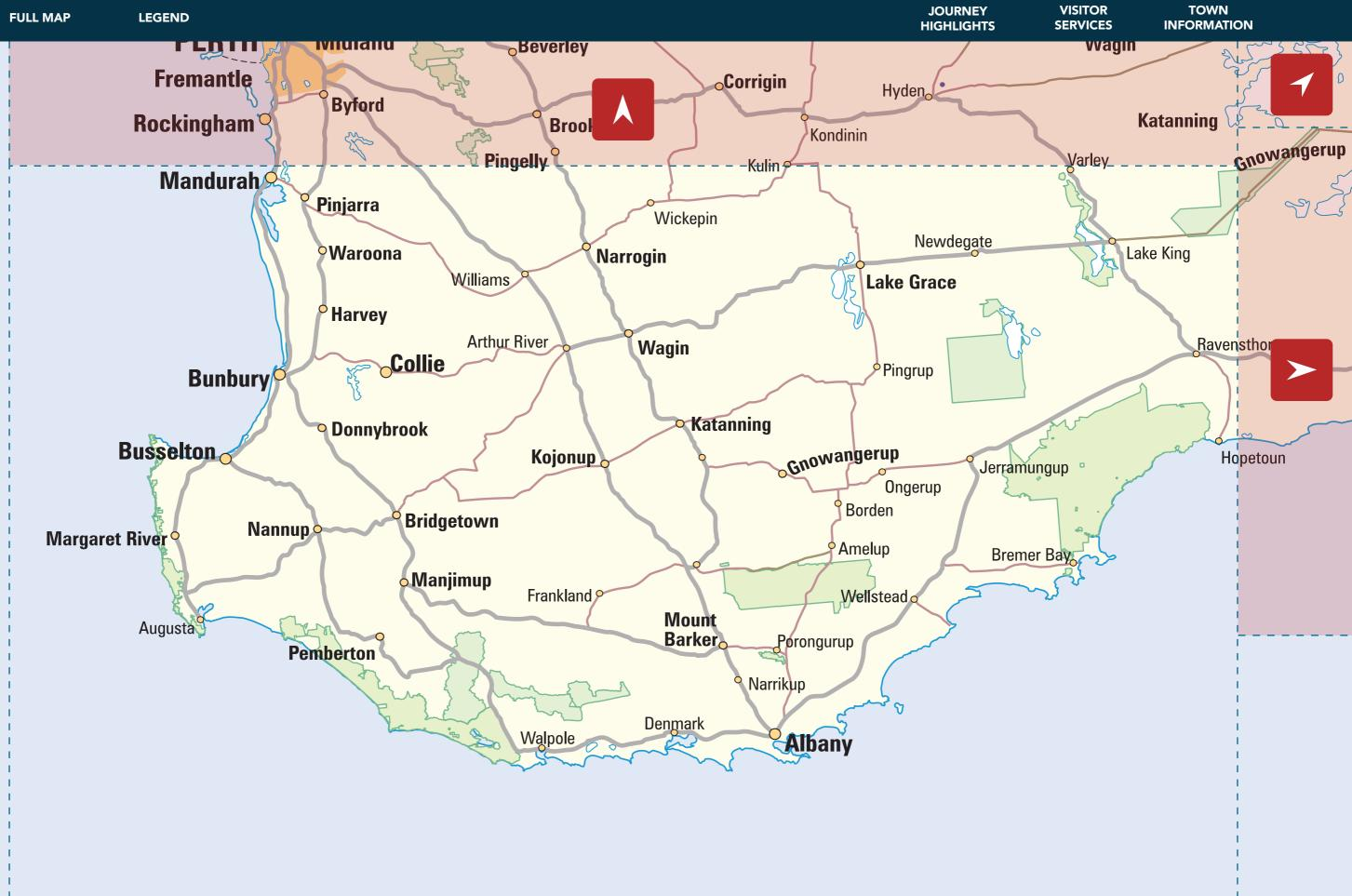
## MAP 2 WESTERN AUSTRALIA

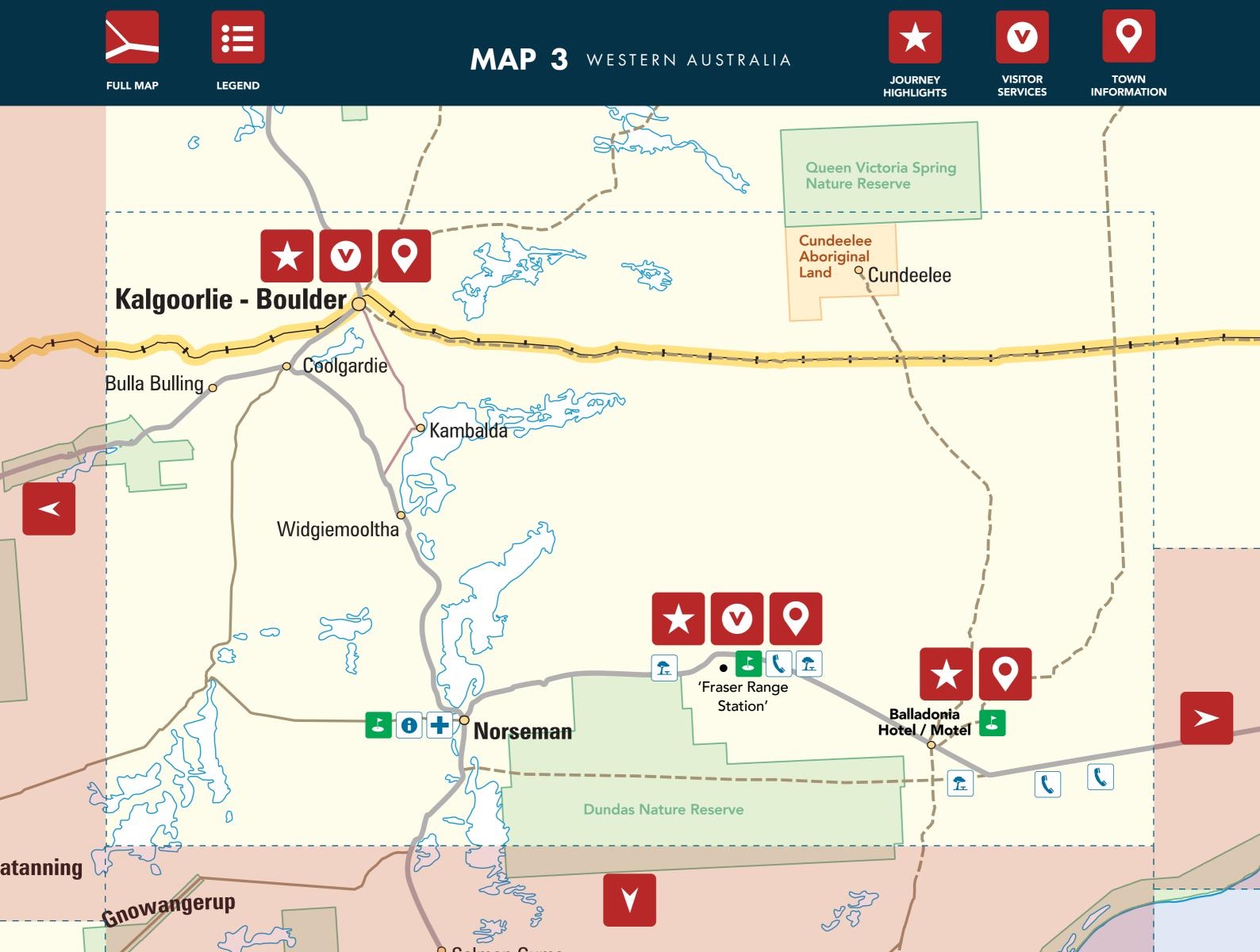


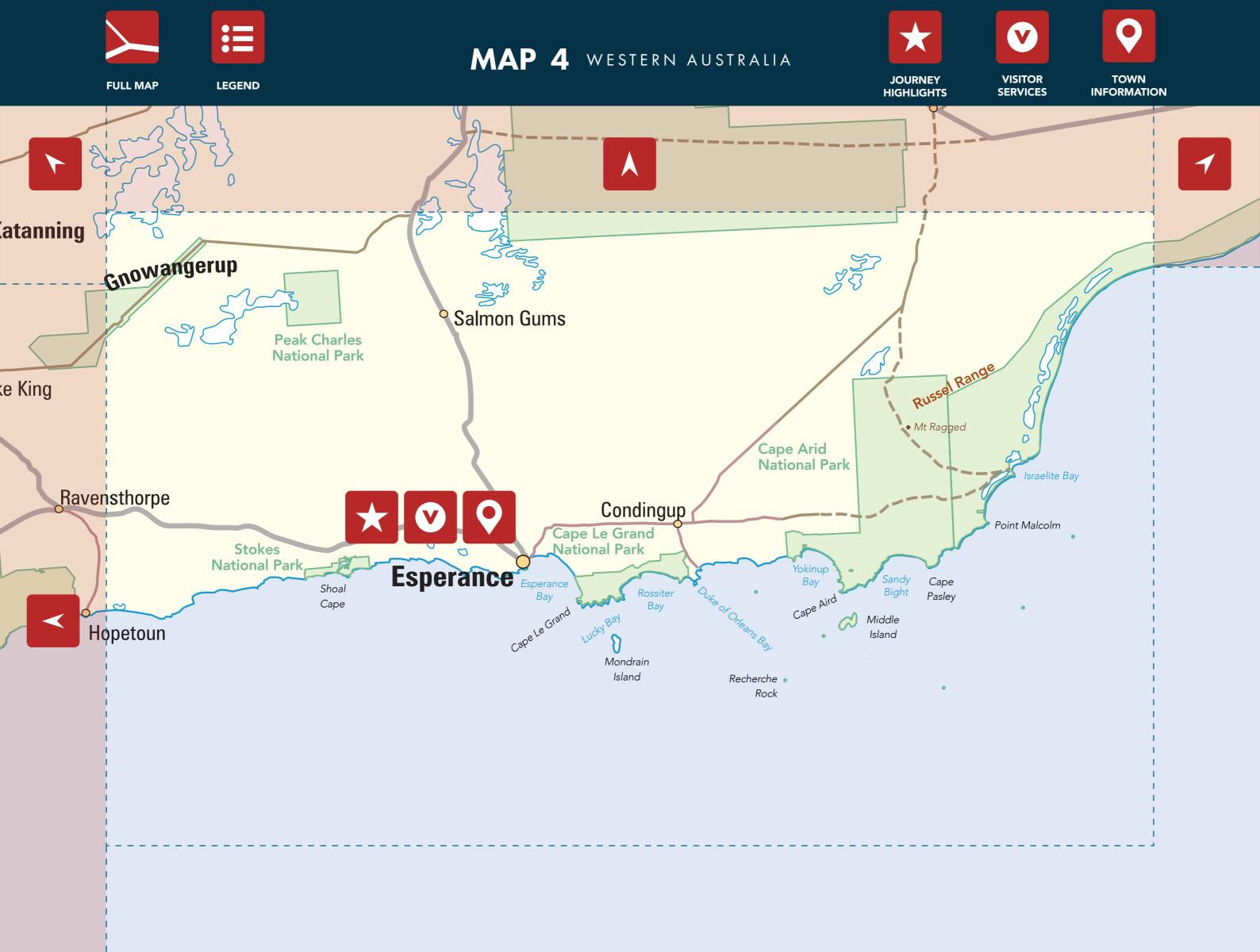




TOWN INFORMATION











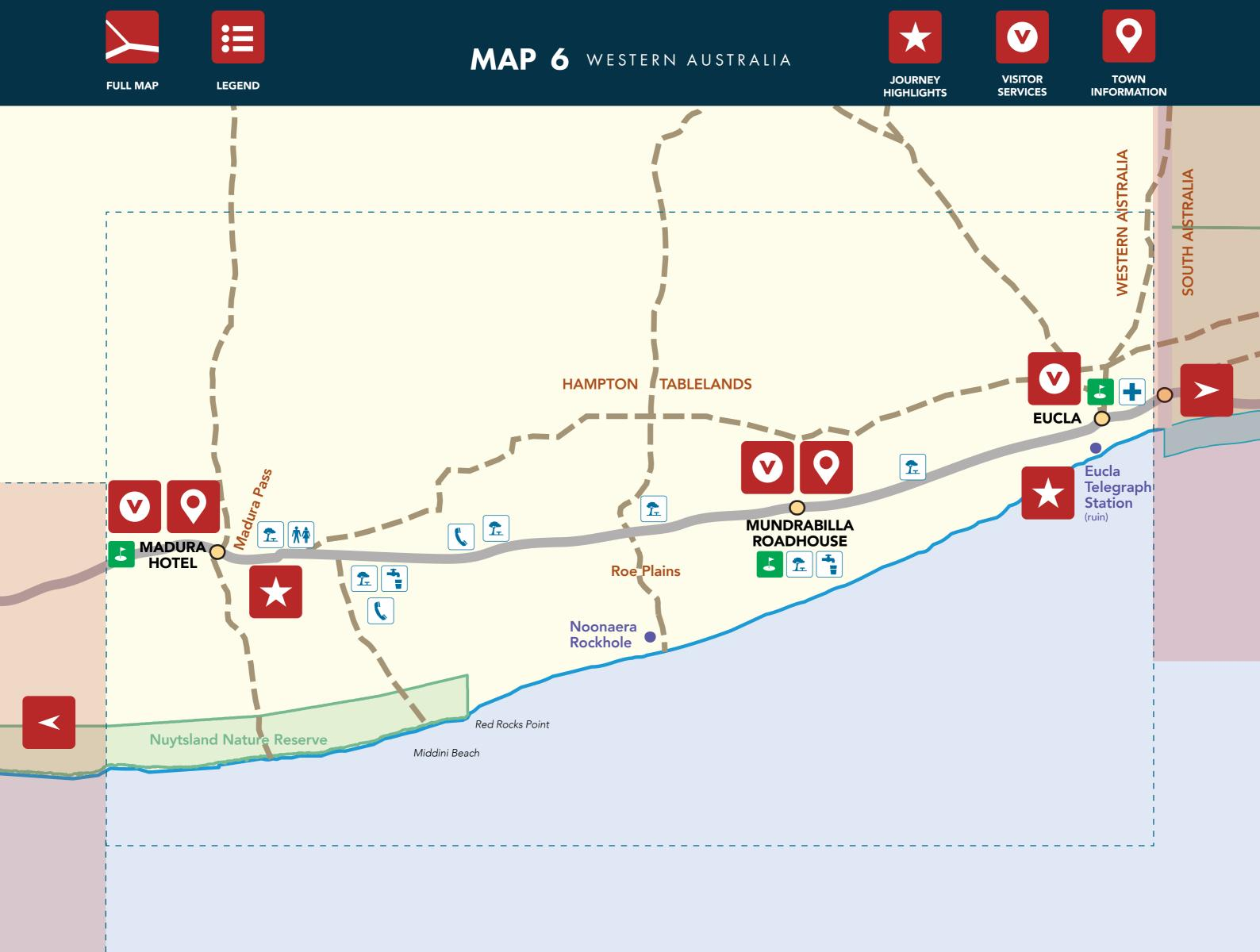
## MAP 5 WESTERN AUSTRALIA



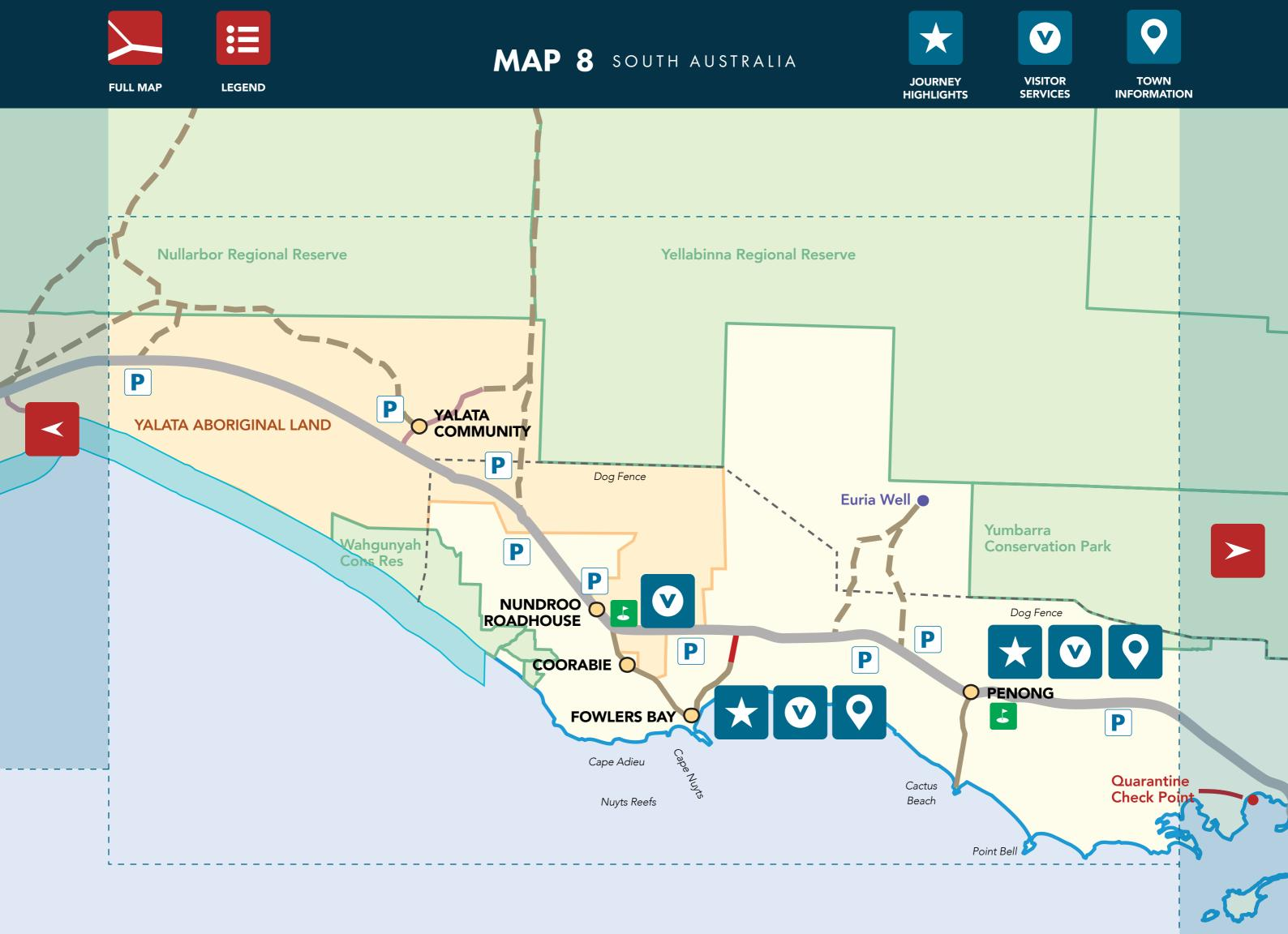


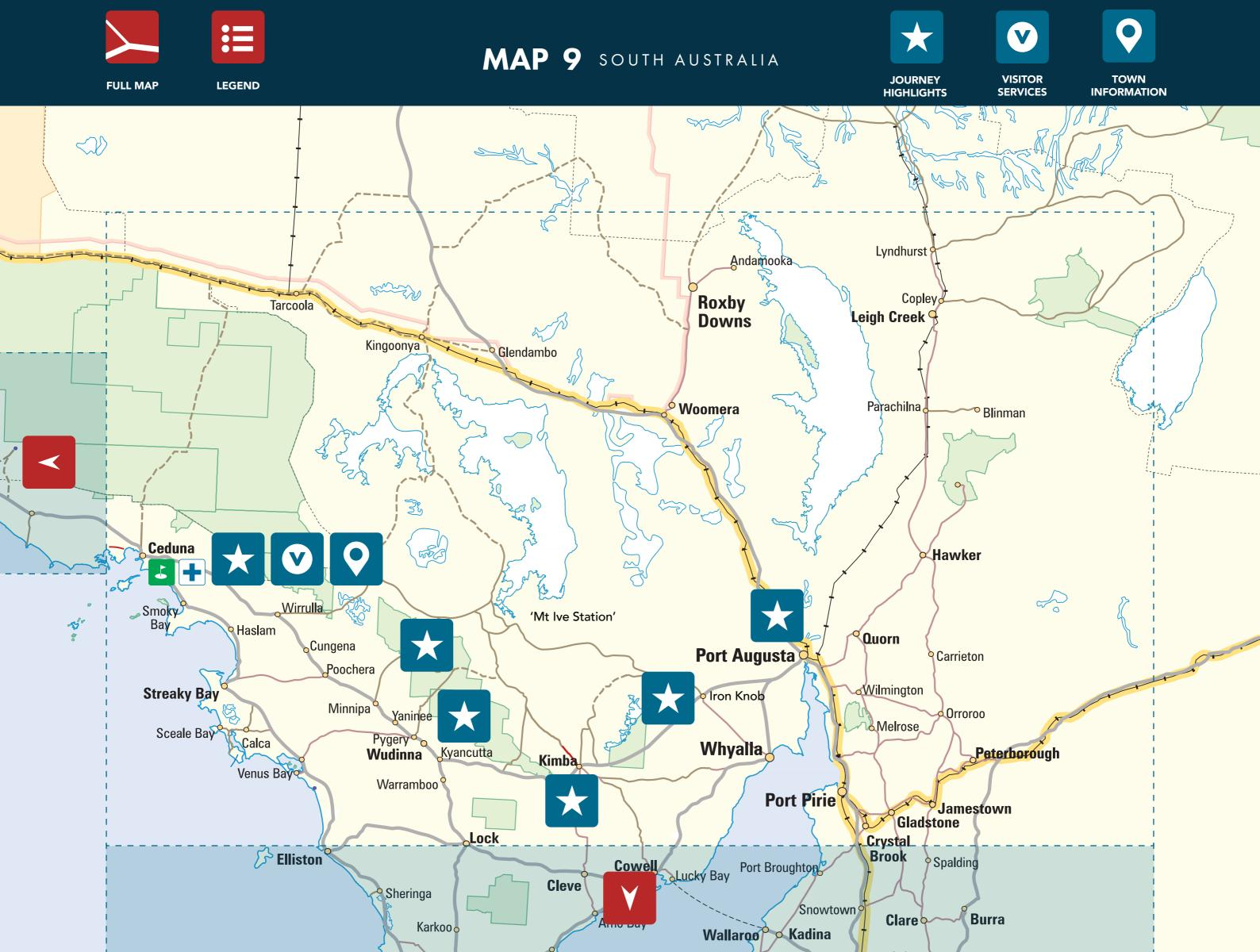
















## MAP 10 SOUTH AUSTRALIA







JOURNEY HIGHLIGHTS **LEGEND** Whyalla Wudinna Kyancutta Kimba Venus Bay Warramboo **9** 







## VISITOR SERVICES WESTERN AUSTRALIA









**MAP 3** 



BACK TO MAP

#### **REGIONAL TOURS**

#### **NULLARBOR TRAVELLER**

Australia's Ultimate Wildlife
Experience - a choice of 6, 9 or 10
day tours between Adelaide and
Perth. Southern Ocean Wildlife
Adventure - 3 day tour.

Contact Craig and Jo Haslam **P**: 1800 816 858 www.thetraveller.net.au

#### **KALGOORLIE**



## DISCOVERY HOLIDAY PARKS - KALGOORLIE

- Self-contained cabins
- 1 and 2 bedroom options
- Executive units
- Accommodation for all budgets
- Powered sites
- Unpowered camping sites
- Internet access
- Camp kitchen
- BBQ's
- Laundry
- Playground
- Swimming pool
- A: 286 Burt Street, Boulder WA 6432
- **P**: 1800 004 800 (FREECALL)
- **P**: 08 9039 4800

kalgoorlie@discoveryparks.com.au www.discoveryholidayparks.com.au

## KALGOORLIE TOURS AND CHARTERS



**P**: 08 9021 2211 www.kalgoorlietours.com

#### **BOULDER**

## DISCOVERY HOLIDAY PARKS - BOULDER

A: 201 Lane Street Boulder WA 6432

**P**: 1800 001 266

boulder@discoveryparks.com.au www.discoveryholidayparks.com.au

#### **NORSEMAN**



#### GATEWAY CARAVAN PARK NORSEMAN



- FSC cabins and O/S vans
- Powered and camp sites
- 2 large spotless ablution blocks
- Laundry, BBQs, camp kitchen
- Pet-friendly (sites only)

Prinsep Street (Next to Caltex) Norseman WA 6443

P: 08 9039 1500 gateway@acclaimparks.com.au

#### **ESPERANCE**



#### ESPERANCE SEAFRONT CARAVAN PARK & HOLIDAY UNITS



- Holiday units from \$200
- En-suite cabins from \$170
- Standard cabins from \$100
- 170 caravan and tent sites from \$40
- Wireless internet 24 hours
- Shop and tour desk
- Large playground
- Dump point and car wash
- Free campers kitchen and BBQ areas
- Free 7th night
- P: 08 9071 1251
- **F**: 08 9071 7003
- **E**: espseafrontcvp@wn.com.au www.esperanceseafront.com

## CAIGUNA

#### **CAIGUNA ROADHOUSE**

- 10 motel units
- 8 budget rooms
- 20 powered caravan sites
- Unlimited unpowered sites
- Meals
- Souvenirs
- Laundry
- 24 hour fuel
- **P**: 08 9039 3459

**E:** caigunarh@bigpond.com







## VISITOR SERVICES WESTERN AUSTRALIA









ACK TO BACK TO MAP MAP

#### **COCKLEBIDDY**

## COCKLEBIDDY WEDGETAIL INN

- 20 A/C motel units
- Telstra mobile
- 20 powered caravan sites
- Campground
- Laundry facilities
- Licenced restaurant and bar
- Roadhouse facilities
- Dine in and takeaway food
- All fuels and gas
- Ice and souvenirs
- No repairs
- EFTPOS / Major cards ATM
- Ambulance first aid
- Open 6.30am 9pm

**P**: 08 9039 3462

E: cocklebiddy@bigpond.com

#### MADURA PASS

#### **MADURA PASS OASIS MOTEL**

- 20 A/C motel units
- Budget style accommodation
- 30 shaded powered caravan sites with amenities block
- Fully licensed bar and restaurant
- Swimming pool
- Takeaway food
- Desalinated water
- All fuels and gas
- Telstra mobile
- Pubilc telephone
- EFTPOS / Major cards ATM
- Open 6.30am 9.00pm

**P**: 08 9039 3464

E: maduraoasis@bigpond.com

#### **MUNDRABILLA**



#### **MUNDRABILLA ROADHOUSE**

- 10 A/C motel units
- 20 powered sites
- Unpowered sites for caravanners and campers
- Showers and toilets
- Licenced restaurant and bar
- Dine in and takeaway meals
- Beer garden
- Public telephones
- Ice and souvenirs
- All fuels
- EFTPOS and major credit cards
- Motorcharge, Motorpass and Fleetcard accepted
- Open 6am till late

**P**: 08 9039 3465

**F**: 08 9039 3244

mundrabilla@internetsat.com.au

#### **EUCLA**



#### **EUCLA MOTOR HOTEL**

- Ocean views
- 22 A/C motel units
- 10 budget rooms
- 40 powered caravan sites/20 campsites
- BBQ's and camp kitchen
- Swimming pool/garden area
- Bar and garden restaurant
- Casual café and takeaways
- Telegraph museum and memorials
- All fuels and gas
- EFTPOS and major credit cards
- Open 6.30am to 8.30pm

**P**: 08 9039 3468

**E**: euclamotel@bigpond.com







VISITOR SERVICES WESTERN AUSTRALIA











MAP

#### **WA/SA BORDER VILLAGE**



#### **WA/SA BORDER VILLAGE**

- 32 A/C motel units with TV
- 8 budget rooms
- 5 x 2 bedroom self contained cabins
- · Backpacker accommodation, restroom, BBQ area
- 44 pwr caravan sites, unpwr camp sites
- Licenced restaurant, bar and pokies
- Dine in and takeaway snacks
- Public telephones
- Fresh water (limited)
- Ice and souvenirs
- · All fuels and gas inc aircraft fuel
- EFTPOS / Major cards ATM
- Open 24 hrs
- Telstra mobile
- Swimming pool

P: 08 9039 3474

• Emergency airstrip

**E:** bordervillagerh@bigpond.com QUARANTINE CHECK POINT



#### **HEAD OF BIGHT VISITOR CENTRE**

- A leading Aboriginal tourism operation, the interpretive centre offers travellers an unparalleled opportunity to view the large numbers of Southern Right Whales and provides viewing platforms with the spectacular backdrop of the Bunda Cliffs and superb pristine beaches.
- Car, coach and caravan parking
- Disabled access
- Food, beverages and merchandise Interpretive Centre and Viewing Platform opening times:

Whale season 1 June to 30 October Off season 1 November to 31 May Fees apply

**P**: 08 8625 6201 www.headofbight.com.au

#### **REGIONAL TOUR**

#### **NULLARBOR TRAVELLER**

Australia's Ultimate Wildlife Experience - a choice of 6, 9 or 10 day tours between Adelaide and Perth. Southern Ocean Wildlife Adventure - 3 day tour.

Contact Craig and Jo Haslam **P**: 1800 816 858 www.thetraveller.net.au

#### **FOWLERS BAY**



#### **FOWLERS BAY ECO WHALE TOURS**



- July October (subject to whale presence)
- Departing from the Fowlers Bay jetty most days
- 2 hour duration
- Cliffs, sealions and dolphin tours also available
- Bookings essential

P: 08 8625 6143 www.fowlerseco.com

#### **FOWLERS BAY ECO CARAVAN PARK**

Powered sites, camp kitchen, Saturday cook-up, beachfront kiosk.

P: 08 8625 6143 www.fowlerscaravanpark.com

#### **COORABIE FARM ACCOMMODATION**

(18kms west of Fowlers Bay on road to Nundroo)

**P**: 08 8625 6126


E: debkloock@bigpond.com

#### **PENONG**

#### **PENONG CARAVAN PARK**

'The Best Little Park on the Plain' Drive thru' sites. Ensuite cabins. Camp sites. Spotless amenities. Undercover BBQ/TV area.

**P**: 08 8625 1111 penongcaravanpark@hotmail.com



#### **HEAD OF BIGHT**







## VISITOR SERVICES SOUTH AUSTRALIA



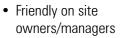




#### **CEDUNA**



#### **BIG4 CEDUNA TOURIST PARK**



- Easy 400m walk to town and beach
- All facilities immaculate
- Ensuite cabins
- Drive through ensuite sites
- Powered sites
- Laundry facilities
- Free BBQ's
- Free WiFi
- LPG Gas bottle refills

A: 29 McKenzie St, Ceduna SA

**P**: 08 8625 2150

P: 1800 252 140 (FREECALL)

E: rest@cedunatouristpark.com www.cedunatouristpark.com



#### **CEDUNA AIRPORT CARAVAN PARK**

- 2 bedroom apartments
- Self contained budget apartments
- 166 powered sites
- Swimming pool and rainwater
- · Licensed restaurant and bar
- Games room
- LPG gas bottle refils
- CMCA member discount

**P**: 08 8625 2416

E: csfoster@bigpond.com

#### **CEDUNA**

#### **CEDUNA BOAT CHARTER / NULLARBOR LINKS TOUR**

Fishing trips for King George whiting or snapper. 4WD Head of Bight whale, outback and golf tours.

Contact Perry Will and Nancy Prior P: 0428 643 519 / 08 8625 3343 perry@cedunaboatcharter.com.au www.cedunaboatcharter.com.au



#### **CEDUNA FORESHORE CARAVAN PARK**



- NEW water front villas
- 6 x 2 bedroom superior cabins
- Ensuite cabins
- FREE complimentary WiFi
- New refurbished amenities
- Drive through powered sites
- Big rigs welcome
- Shady powered and unpowered sites
- Pets allowed (conditions apply)
- Free BBQ'S
- NEW camp kitchen
- Bait / Tackle / Ice
- Linen hire available

• Close to boat ramp and CBD

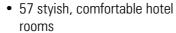
P: 08 8625 2290

P: 1300 666 290 (FREE CALL) cedunatoptourist@bigpond.com cedunaforeshorecaravanpark.com.au

#### **CEDUNA**



#### **CEDUNA FORESHORE HOTEL MOTEL**



- Set on the foreshore of Murat Bay
- 40metres from the beach, jetty and town centre
- Bistro open daily for lunch and dinner
- · Saloon bar open daily for snacks and drinks
- Sports bar open daily for snacks and drinks, pool table, Pub Keno, Lotto and TAB Services, and large flat screen televisions with the latest sports action
- Gaming room with 40 machines
- Cellarbrations bottleshop
- Conference facilities
- Guest laundry
- WiFi and broadband internet access
- Cable television
- Secure, car parking

**Reservations:** 1800 655 300 P: 08 8625 2008

frontoffice@cedunahotel.com.au www.cedunahotel.com.au

#### **CEDUNA HOLIDAY HOME**

Four bedroom holiday home. Fully furnished, all linen supplied. 10 min walk to beach and town centre. Pets welcome

**P**: 08 8625 2471 M: 0427 095 527

#### **CEDUNA**



#### **CEDUNA SHELLY BEACH CARAVAN PARK** family parks



- · Luxury beachfront spa villa's - Foxtel
- 2 x 2 bedroom self-contained ensuite cottages
- 8 x 1 bedroom self-contained ensuite cottages
- R/C A/C, disabled facilities
- Powered sites, 14 drive through, 4 ensuites, 1 bath, playground, dump point
- · Camping, camp kitchen, BBQ's, wireless internet and kiosk
- TV. games room, laundry. linen hire
- Kiosk, bait, fish cleaning, crab cooker & net hire Car & boat wash bay,
- beach access Modern clean amenities, rainwater
- Pets allowed on leash bond
- Buggy hire
- Ideal snorkelling, swimming beach, excellent fishing
- EFTPOS and major cards, 24 hr Reception

**P/F**: 08 8625 2012

www.cedunacaravanpark.com.au

#### **CEDUNA**

#### **CHINTA AIR - SCENIC FLIGHTS**

From Ceduna, enjoy scenic flights to view the stunning west coast scenery all year round. July to October only, take a scenic flight from Nullarbor Roadhouse over the Head of Bight Marine Park to see the Southern Right Whales and the Bunda Cliffs on the edge of the Nullarbor. Bookings essential.

Enquiries (9am to 4pm, Mon to Fri)

P: 08 8625 9051 **M**: 0428 244 682

**E**: info@chinta.com.au



#### **HIGHWAY ONE CEDUNA**



- · Deluxe rooms available
- 20 air-conditioned rooms
- Free AUSTAR
- Free WiFi
- 24 hour check-in
- Fresh coffee
- 24 hour fuel
- Shower and toilets
- ATM

**P**: 08 8625 2208

**E**: highwayone@bigpond.com www.highwayone.com.au

#### **CEDUNA**



#### **SCOTDESCO ABORIGINAL COMMUNITY**

- · The big wombat
- Expresso coffee
- Cold drinks
- Aboriginal art gallery
- Aboriginal artefacts
- Souvenirs
- Toilets and showers Pre-arranged tours
- Pre-arranged bush tucker tasting

• Public telephone Open Monday to Friday 9am to 5pm

**P**: 08 8625 6222

E: scotdesco.cdep@bigpond.com





## VISITOR SERVICES SOUTH AUSTRALIA



**JOURNEY** 





MAP



**MAP 10** 

MAP

#### **BAIRD BAY**

#### **BAIRD BAY OCEAN ECO EXPERIENCE**

Sealion and dolphin swimming and sightseeing tours. Fully supervised. Wetsuit, mask and snorkel provided.

P: 08 8626 5017

E: sealions@bigpond.com www.bairdbay.com

#### **VENUS BAY**

#### **VENUS BAY CARAVAN PARK**

Absolute waterfront, drive thru and beachfront sites, waterfront and ensuite cabins, modern amenities, laundry and disabled facilities, fish cleaning and kiosk.

P: 08 8625 5073

enquire@venusbaycaravanparksa.com.au www.venusbaycaravanparksa.com.au

#### **COODLIE PARK**



#### **COODLIE PARK**

#### Surprisingly different

- Self contained cottages ecritified
- Bed and breakfast
- Private bush camping
- Pioneer rooms (shared rooms) You can enjoy:
- Coastal drives, scenic flights, sunsets, night wildlife tours and ask about our "Billion Stars Hotel Tour"
- Beach fishing, swimming, diving and much more!
- Small conference groups welcome

#### **P**: 08 8687 0411

E: info@coodliepark.com.au www.coodliepark.com.au

#### **WUDINNA**



#### **WUDINNA GAWLER RANGES MOTEL & CARAVAN PARK**

- Located on the Eyre Highway, eastern end of Wudinna
- 9 deluxe motel rooms
- 14 standard and economy motel rooms
- 1 deluxe cabin
- 4 standard cabins
- 20 powered sites (11 drive through)
- Camping sites
- Licensed restaurant and bar
- Foxtel / WiFi
- Swimming pool
- Truck parking bay
- Tourist information for Gawler Ranges National Park and **Granite Trails**
- Dump point / gas refill / free BBQ / laundry
- Pets allowed (conditions apply)
- Clean amenities

**P**: 08 8680 2090 gawlerrangesmotel@gmail.com www.gawlerrangesmotel.com

#### **GAWLER RANGES**

#### **GAWLER RANGES SAFARIS**



**P**: 1800 243 343 or 0428 827 375 www.gawlerrangessafaris.com

#### MT IVE



#### MT IVE STATION

- Shearers quarters (BYO linen / or hire)
- Stone quarters rooms (made beds)
- Camp ground (powered and un-powered sites)
- Shared bathroom facilities
- Bush camping
- Ridge top scenic tracks
- Self drive 4WD and 2WD tracks
- Guided tours (by arrangement)
- Lake Gairdner (private access)
- Organ pipe rock formations
- Bush walking
- Bird watching
- Basic kiosk and Spinifex Liquor Bar
- Gas BBQ
- Eftpos and fuel available
- Pets welcome on a leash
- 200 km west of Port Augusta

#### **P**: 08 8648 1817

E: info@mtive.com.au www.mtive.com.au

#### **KIMBA**



#### KIMBA ROADHOUSE **MOTEL & CARAVAN PARK**

- Located on the Eyre Highway, Kimba
- Open 7 days 7am 8pm
- Fully licensed restaurant open from 7am
- Tourist information and souvenirs
- LPG, diesel, ULP, PULP, oils and BBQ gas
- Takeaway foods and cold drinks
- Ice, auto accessories, CDs
- 14 clean, comfortable air-conditioned motel rooms
- 30 drive through powered sites in quiet bush setting - Top Tourist

#### **P**: 08 8627 2040

E: info@kimbaroadhouse.com.au

#### **PORT LINCOLN**



#### **QANTASLINK TUNARAMA FESTIVAL**

- Every Australia Day weekend in Port Lincoln SA
- 40 events over 3 days
- World Championship Tuna Toss
- Seafood Long Table
- Free entertainment on stage
- Charity quest awards
- Fireworks
- Street parade
- Kid's events Prizemoney
- Gourmet stalls
- Show rides
- Superb location on foreshore

www.tunarama.net

#### **MIKKIRA STATION**

Picnic, caravan and camping ground.

Koalas in the wild. Bird watching. Open all year (except days above 30°). Permits required.

**P**: 08 8685 6020 www.mikkirakoalas.com





## VISITOR SERVICES SOUTH AUSTRALIA









#### **WHYALLA**



#### DISCOVERY HOLIDAY PARKS - WHYALLA FORESHORE

- Self-contained cabins
- Accommodation for all budgets
- Powered sites
- Unpowered camping sites
- Internet (wireless)
- BBQs and camp kitchen
- Children's bathroom
- Hire equipment
- Jumping pillow
- Playground
- Laundry
- Beach frontage

**A:** Broadbent Terrace, Whyalla SA 5600

P: 1800 352 966 (FREECALL)

**P**: 08 8645 7474

whyalla@discoveryparks.com.au www.discoveryholidayparks.com.au

#### **WHYALLA**



#### **STOP IN WHYALLA**

- HMAS Whyalla tours
- Maritime museum
- Tour OneSteel's plant
- Swim at the foreshore
- Dolphins in the marina
- Swim with giant cuttlefish
- Leisure Centre water slide
- Picnic in our lovely gardens
- Mt Laura Homestead Museum
- Climb the Point Lowly Lighthouse
- Gulf views at Hummock Hill
- Lots of great eateries

Come and see us at the Visitor Centre, Lincoln Highway, Whyalla. Look out for the ship! Open 9am - 5pm Mon-Fri; 10am-4pm Weekends and Public Holidays

**P:** 08 8645 7900 whyalla.yourvisitorguide.com.au

## **PORT AUGUSTA**



## NUTTBUSH RETREAT CARAVAN PARK AND FUNCTION CENTRE

#### \*\*\*

- Located 40 km west of Port Augusta on Eyre Highway
- Powered & unpowered sites
- A/C family/twin/double/single and bunkrooms
- Ask about our contractor rates
- Licensed woolshed dining and conference room (bookings essential)
- Swimming pool
- Recreation room
- Equipped camp kitchen
- BBQ and laundry
- Pets allowed on leash (not in rooms or buildings)
- Ideal base to explore the region

#### **P**: 08 8643 8941

**E**: contact@nuttbush.com.au www.nuttbush.com.au







## JOURNEY HIGHLIGHTS WESTERN AUSTRALIA





#### **EUCLA TELEGRAPH STATION RUINS**



Opened in 1877, the Eucla Telegraph Station helped link WA with the rest of Australia and the world, sending 11,000 messages annually (just 33 years after Samuel Morse invented the telegraph). The first message, sent to Perth, 8 December 1877 stated "Eucla line opened. Hurrah."

#### **MADURA PASS**



From the top of the Madura Pass lookout, visitors will obtain spectacular views of the Roe Plains. Settled in 1876, Madura Station was used to breed horses for the British Army (India).

#### **EYRE BIRD OBSERVATORY**



The Eyre Bird Observatory is housed in the historic Eyre Telegraph Station that was built in 1897. Day visitors are welcome (entry fee applies) or stay overnight. Accommodation and meals are available. Advanced bookings are preferred. Turn off

17km east of Cocklebiddy, 4WD access only for final 12km. Free pickups for 2WD overnight guests by prior arrangement. Phone 08 9039 3450.

#### **CAIGUNA BLOWHOLE**



This unique blowhole makes for an interesting diversion, 5km west of Caiguna. Follow the signs.

## AUSTRALIA'S LONGEST STRAIGHT ROAD



Stop for a photo opportunity at the road sign that promotes Australia's longest straight stretch of roadway at 145kms.

## BALLADONIA CULTURAL HERITAGE MUSEUM



The Cultural Heritage Museum uses the latest in computer-controlled interactive technology to recreate the area's history. Aboriginal Dreaming, pioneers, Afghan cameleers and the crash landing of NASA's Skylab in 1979 are all included.

#### **FRASER RANGE STATION**



On the edge of the Nullarbor you are confronted by a range of scenic granite hills—the Fraser Range—surrounded by the world's largest eucalyptus hardwood forest. As the first station settled on the Nullarbor, Fraser Range Station is steeped in a history that is still evident today with its stone buildings, gully dams and tanks originally constructed utilising convict and Aboriginal labour. Camping and accommodation available.

#### **NORSEMAN**



In Norseman, a spectacular panoramic view awaits those visitors who take the short 2km drive up to Beacon Hill. Be regaled with history from the display boards on the quaint information hut that perches at the top. You can also enjoy a short walking trail through the beautiful bushland that leads off the top of the hill.









## JOURNEY HIGHLIGHTS WESTERN AUSTRALIA





#### **WAVE ROCK (HYDEN)**



Located just 4km east of Hyden, Wave Rock rises 15m above the ground like a giant wave about to break. It is streaked with vertical bands of red, ochre and sand grey, simulating the rolling movement of the sea.

#### **ESPERANCE**



The Esperance region contains six national parks including Cape Le Grand and the Fitzgerald River. A climb to the top of Frenchman's Peak at Cape Le Grand National Park will provide a panoramic view of the surrounding area. There are thrilling four-wheel-drive tours of coastal areas and sand dunes available, as well as some excellent self drive routes, including the Great Ocean Drive.

#### **KALGOORLIE-BOULDER**



Visit the WA Museum and Hannans North Tourist Mine to gain an insight into the rich history of the Eastern Goldfields and the city's mining heritage. Kalgoorlie offers a range of day and half day tours that give you a glimpse of life in a major Goldfields town, covering everything from history through to the awesome Super Pit mine at the edge of Boulder. Just out of Kalgoorlie a visit to Coolgardie and the famous Gormley Sculptures "Inside Australia" exhibit at Lake Ballard is a must.

There is a quarantine checkpoint at WA/SA Border Village for traffic entering Western Australia and at Ceduna for traffic entering South Australia.

Fruit, vegetables and certain plant material will be confiscated.







## JOURNEY HIGHLIGHTS SOUTH AUSTRALIA





#### VISITOI N SERVICE

## WADLATA OUTBACK CENTRE (PORT AUGUSTA)



Offers a range of fascinating hands-on displays about Aboriginal Dreaming, European settlement, regional geology, mining and more.

#### PORT LINCOLN (DETOUR SOUTH)



Home to Australia's largest commercial fishing fleet, it's the place to visit to discover the Seafood Capital of Australia. s wim with tuna, sealions and cage dive with Great White sharks, cruise the marina and try local seafood at one of the restaurants.

#### **IRON KNOB**



The mining museum includes displays of old mining equipment, mineral specimens and interpretive photographs. If time allows consider a mine lookout tour.

#### KIMBA WALKING/BIKE TRAILS



The Roora Reserve Nature Trail is 3kms long, with 2kms of easy walking/riding through the old Roora Water Reserve, with the 3rd km gradually rising as you reach the Whites Knob Lookout.

Moseley Nobs Walking Trail is 2.8 km long, passing up the valley between two of the nobs to the "Botenella Native Well"

## THE AUSTRALIAN FARMER SCULPTURE - WUDINNA



Located on the Eyre Highway at Wudinna is the wonderful granite sculpture known as the "Australian Farmer". Sculpted by reknowned artist Marijan Bekic, the work depicts the settlement of the upper Eyre Peninsula and is symbolic of the highs and lows of agricultural life in the region. The sculpture was funded entirely by the community and its pioneering families, utilizing locally sourced materials, resources and volunteers.

#### **GAWLER RANGES NATIONAL PARK**



Gawler Ranges National Park is a 120,000ha reserve and is situated 40km north of the Eyre Highway. It boasts volcanic rock hills, dramatic scenic beauty, abundant wildlife and seasonal wildflowers. Camping, bushwalking and passive nature study are popular activities undertaken in the park.

## CEDUNA ABORIGINAL ARTS & CULTURE CENTRE




Opened in July 2001, this has been an initiative of Eleanor Coleman—a local Indigenous artist—and the local Aboriginal community. The business has established itself with a strong reputation for producing unique, high quality, authentic Aboriginal art and craftwork. The building itself is a work of art and its interior displays make it well worth a visit.

#### **PENONG WOOLSHED MUSEUM**



A community-run museum featuring historical artefacts and memorabilia as well as a fine selection of local arts and crafts.









## JOURNEY HIGHLIGHTS SOUTH AUSTRALIA





#### **FOWLERS BAY**



A whale watching paradise in winter, a fisherman's paradise all year round! The perfect base to explore the rugged coastline, perfect beaches and sand dunes that run for miles.

#### **HEAD OF BIGHT**



Just 12km off the Eyre Highway is Head of Bight—a premier whale watching area of Australia—where the white sand dunes and beaches meet the Bunda Cliffs of the Nullarbor. Up to 170 Southern Right Whales may gather at any one time. The boardwalks at the Head of Bight ensure fantastic vistas of these beautiful creatures and the sheer drop of the towering cliffs into the pounding Southern Ocean. Whale watching season starts 1st May through to 31st October. Fees apply.

Please Note: Head of Bight carpark (depending on where you park) can be up to 300 metres from the boardwalk. All areas are wheelchair accessible right from the carpark to the viewing platform. Wheelchairs are available from the Interpretive Centre free of charge for those who cannot do the walk.

#### **NULLARBOR BUNDA CLIFFS**



Three coastal lookouts, the first located 50km West of Nullarbor. The Plain drops 90 metres into the pounding Southern Ocean. The Bunda Cliffs stretch in an unbroken natural rampart for over 200km from Twin Rocks, Head of Bight to the Merdayerrah Sandpatch.


#### **WA/SA BORDER VILLAGE**




Border Village International Signpost and "Rooey II" statue - photo opportunity.

There is a quarantine checkpoint at WA/SA Border Village for traffic entering Western Australia and at Ceduna for traffic entering South Australia.

Fruit, vegetables and certain plant material will be confiscated.



# WESTERN AUSTRALIA



Sun, adventure, an awesome natural environment and friendly people - it's what you'll find on a holiday in Western Australia whatever time of year you visit.

Nowhere else in the world can you experience and interact with such unique natural attractions.

Dive with the world's largest fish - the whale shark, snorkel with manta rays, swim with wild dolphins, walk amongst the tree tops of ancient timbers or explore the gorges of the World Heritage listed Bungle Bungle formations with the help of an Aboriginal guide.

Australia's North West is renowned for its spectacular outback wilderness - with breath-taking gorges, cascading waterfalls, pristine beaches, remote islands and tropical Broome.

Australia's Coral Coast is a marine playground where you will encounter inquisitive sea lions, playful dolphins and giant whale sharks. Explore the Shark Bay World Heritage Area or get close to nature at the Ningaloo Marine Park.

Australia's Golden Outback covers the rich red earth of the Gascoyne-Murchison. The Wheatbelt—with its rich farmland and rock formations, gold rush history and Australian architecture around Kalgoorlie—and the turquoise waters and white beaches of Esperance. Each year, from July to October, you'll be immersed in the biggest wildflower display on earth.

Perth is Western Australia's capital, renowned for its warm, sunny coastal climate and relaxed lifestyle. Nestled on the banks of the Swan River and flanked by the stunning Kings Park botanical gardens, Perth is a city in harmony with nature.

To the south of Perth, you will find rolling hills, majestic forests, the award-winning wine regions of Margaret River, spectacular beaches and breathtaking scenery. Go hiking, surfing, diving and caving or just tantalise your taste buds with fine wines and outstanding cuisine.

What are you waiting for? Start planning your Western Australian holiday today.

WESTERN AUSTRALIA



## **Experience Perth**

Welcome to Australia's western gateway - Perth. This vibrant riverside capital offers a wealth of holiday experiences and activities.

## **Australia's North West**

Explore the last frontier - a land of spectacular gorges, cascading waterfalls, untouched wilderness and magnificent islands.

## **Australia's Coral Coast**


Encounter a marine wonderland boasting a pristine coral reef, giant whale sharks, graceful manta rays and playful dolphins.

## **Australia's Golden Outback**

Discover the outback with its rich red earth, farm and station stays, carpets of wildflowers, fascinating gold rush history and picturesque sugarwhite beaches.

## **Australia's South West**

Indulge in an alluring combination of premium wines, majestic forests, stunning beaches and breath-taking scenery.



The Western Australian Visitor Centre has all the free advice and information you'll need to help make the most of your holiday to Western Australia. You can also secure your copy of these comprehensive regional holiday planners by visiting or phoning the Visitor Centre.

55 William Street (cnr Hay Street), Perth

Phone: 1300 361 351

International Callers: +61 8 9483 1111 Email: travel@westernaustralia.com

www.westernaustralia.com



## **Perth to Albany**



The beautiful riverside city of Perth is nestled on the banks of the Swan River and flanked by the stunning Kings Park botanical gardens. Nearby are some of the best beaches in Australia. Blessed with a superb climate, and a relaxed, easy going lifestyle, Perth is the gateway to Western Australia and your Nullarbor adventure.

From the city, head south for world class wineries, luxury accommodation and forests of tall timber.

The vibrant city of Bunbury is located on a peninsula surrounded by blue waters of the Indian Ocean, Koombana Bay and Leschenault Inlet. Here you'll find attractions such as Big Swamp Reserve and Boardwalk, and the Dolphin Discovery Centre.

Further south are superb Margaret River surfing beaches, arts and craft galleries and rugged coastal features.

Albany is an historic whaling town well-known for its natural attractions, including The Gap and Natural Bridge. Enjoy the stunning harbour views from Mount Melville or Mount Clarence and be sure to visit Whale World.

www.westernaustralia.com.au

## **Esperance**



Esperance is a picturesque town nestled on the shores of Esperance Bay. The Recherche Archipelago is made up of a necklace of more than 110 islands and islets, adorning the coast of this beautiful region. There are many spectacular attractions and tours including:

- National Parks. There are six in the area with Australia's whitest beaches, stunning flora and fauna and camping facilities. Drive yourself or take a coach or 4WD tour.
- Wildlife cruise of the bay. Observe sea lions, sea eagles, dolphins, whales (June-October) and many species of birds such as the rare Western Cape Barren Geese.
- Woody Island. Camping and safari hut accommodation awaits.
- The Great Ocean Drive. Discover the Wireless Hill Lookout, Twilight Cove, historic Observatory Point and wind farms.
- Fitzgerald River National Park. Over 1,900 species of wildflowers.

**Esperance Visitor Centre Museum Village, Dempster Street** 

Phone: 1300 664 455

Email: info@visitesperance.com

www.visitesperance.com

## Norseman



Norseman is an historical gold mining town and Western Australia's gateway to the Nullarbor. Legend has it that a prospector named Laurie Sinclair tethered his horse "Hardy Norseman" to a tree overnight in the 1890s. By morning the horse had unearthed a piece of gold-bearing quartz by pawing the ground. Over 5 million ounces of gold have been taken out of Norseman, making it the second richest goldfield in WA. Norseman is also one end of the Granite and Woodlands Discovery Trail, a 300km unsealed road from Norseman to Hyden with excellent interpretive signage and some of Australia's most pristine woodlands. Norseman offers a range of services and facilities for travellers. Don't miss:

- Beacon Hill Lookout and Walk Trail. A 360° panorama of town and surrounding bushlands.
- Tin Camels and the statue of Norseman.
- Dundas Coach Road Heritage Trail.
- Get your Nullarbor crossing certificate from the Tourist Centre.
- Gemstone fossicking, ancient Dundas Rocks and Bromus Dam picnic area.

**Norseman Visitor Information Centre Roberts Street** Information, accommodation and maps

Phone: 08 9039 1071

Email: tourism@norseman.info

## **Fraser Range**



On the western edge of the Nullarbor is a scenic range of granite hills surrounded by the world's largest eucalyptus hardwood forest. There are more than 20 species of eucalypts found in this area. The historic Fraser Range Sheep Station is located within this region.

- Enjoy unique surroundings as you stay in the historic stone shearers quarters or the picturesque A-grade caravan and camping grounds.
- Discover many and varied flora and fauna on the station.
- Scenic bush walks through the natural botanical gardens and range.
- Take a guided tour of the station, historic sites and granite mines.

Phone: 08 9039 3210

www.FraserRangeStation.com.au



## **Balladonia**



Loosely translated, "Balladonia" comes from the Aboriginal word meaning "big red rock". Balladonia made world headlines in 1979 when space debris from Skylab landed 40km east on Woorlba Sheep Station.

- Cultural Heritage Museum, computercontrolled interactive technology to recreate the area's history (Balladonia Hotel complex).
- Arid Desert Woodland (counted among the world's oldest and most dense landscapes).
- Newman Rocks is a popular spot for a break from the long black strip (1km off road).
- Cape Arid National Park and Israelite Bay access points (via 4WD track - check conditions).

## Caiguna



The stunning Baxter cliffs are named after Edward John Eyre's overseer, John Baxter, who tragically lost his life on 29th April 1841. The "90 Mile Straight" from Caiguna to Balladonia is the longest straight stretch of highway in Australia (146.6km).

- Caiguna Blowhole. 5km west of Caiguna (follow the signs).
- "Australia's longest straight road" sign (photo opportunity).

## Cocklebiddy



Originally established as an Aboriginal mission in early pioneer times, it is a nature lover's paradise.

- Chapel Rock formation and picnic area, located 4km east of Cocklebiddy. Look for a track on the side of the road.
- Twilight Cove is a popular fishing and whale watching spot, 32km south of Cocklebiddy (4WD track).
- Eyre Bird Observatory housed in the Historic Eyre Telegraph Station. Phone 08 9039 3450.
- Spectacular Baxter Cliffs and Nuytsland Nature Reserve are located southwest of Cocklebiddy by way of a rough 4WD track. Check road conditions locally.

For more information on these towns click here to visit: www.australiasgoldenoutback.com



## Madura



Midway between Adelaide and Perth, Madura Station was settled in 1876 and bred horses for the British Army (India).

 Madura Pass has spectacular views of the Roe Plains and views towards the Southern Ocean from the look out at the top of the pass.

## Mundrabilla



Descending from the Nullarbor Plain, via scenic Eucla Pass, Mundrabilla has regular services for the traveller.

 Australia's biggest meteorite was discovered nearby, weighing over 10 tonnes.

## **Eucla**



In the early 1900s, Eucla had a population of over 100 and was the busiest telegraph station in Australia beyond the capital cities.

The Eucla Telegraph Station opened in 1877 and helped link WA with the rest of Australia and the world, sending 11,000 messages annually (just 33 years after Samuel Morse invented the telegraph). The first message sent to Perth on 8th December 1877 stated "Eucla line opened. Hurrah".

- Old Telegraph Station Ruins. 4km south of highway.
- Museum & Bureau of Meteorology.

- Golf Course.
- Eucla National Park and Delisser Sand hills (4WD recommended).

#### **Detour - Forrest**



"For-rest" - 121km NW of Eucla (approx. 4hrs)

- Rock-hop in 4WD.
- Fuel, accommodation and camping.
   Refer www.forrestairport.com.au

For more information on these towns click here to visit: www.australiasgoldenoutback.com

## You may be trafficking fruit fly. STOP.

Do not travel into South Australia with fruit and vegetables.

You may be carrying pests and diseases.


Call the Fruit Fly Hotline 1300 666 010

FINES & PENALTIES APPLY
QUARANTINE MATTERS





GOLDEN QUEST DISCOVERY TRAIL





The Golden Quest Discovery Trail is a self-drive adventure in one of the world's most famous gold-producing regions. The circuit trail—from Coolgardie in the southern Goldfields to Laverton in the north—passes many interesting sites of historical and cultural significance.

The 965km Golden Quest Discovery Trail can be enjoyed in parts or as a whole. Whether you use Kalgoorlie-Boulder as a base for day visits or you plan to set out on a three or four day journey, the experiences found along the trail are sure to be memorable. A 4WD will be required to complete

the entire trail, however much of it can be experienced using a conventional vehicle.

Along the Trail you will trace the steps of some of Australia's greatest explorers and pioneers. See the once famous Poseidon Nickel Mine at Mt Windarra and the new nickel mine at Murrin Murrin.

Spend some time discovering the inspirational Lake Ballard where renowned international sculptor Antony Gormley has created 51 sculptures on a remote salt lake.

Visit the historic precinct at Gwalia, near Leonora. Once a bustling gold mining town with a population of some 3000, today Gwalia is a ghost town where visitors can explore a shanty town and visit the museum or, stay in Hoover House,


which was commissioned by Herbert Hoover the 31st President of the United States.

Kalgoorlie-Boulder, is the home to the Golden Mile Super Pit - 3.7km long, 1.5km wide and 480m deep open cut gold mine, the largest in the southern hemisphere. Take time to also travel to Coolgardie, dubbed "Mother of the Goldfields" and site of the original gold discoveries. See the historic streetscape, call into the Goldfields' Exhibition Museum, pay a visit to Warden Finnerty's House and locate famous explorer Ernest Giles headstone in the cemetery.

The 120 page Golden Quest Discovery Trail Guidebook and 2 CDs can be purchased at Visitor Centres, the RAC and selected Western Australian bookstores and online at

www.goldenquesttrail.com





Welcome to South Australia - a state of contrasts and surprises. Discover the diversity of our unique landscapes, immerse yourself in the local lifestyle and unearth the fresh tastes of our regions.

The road from Adelaide to Perth is a drive of a lifetime. Hugging a rugged coastline with dramatic cliffs, deserted beaches and awesome National Parks, the route to Western Australia offers experiences you won't find anywhere else in the world!

Your only dilemma will be how to fit all the sights of this epic journey into your timeframe!

The journey begins in Adelaide. Surrounded on all sides by parklands, it's a city with an elegant and relaxed lifestyle.

Your coastal adventure begins as you head west to the Yorke Peninsula, where the coast includes rugged shores, sheltered coves and hidden bays. Seafood-lovers will be in heaven on Eyre
Peninsula, aptly named Australia's Seafood
Frontier. As you journey south you will discover
some of the nation's best seafood including, King
George whiting, oysters, tuna, prawns, calamari,
kingfish, snapper, lobster, abalone, mussels—to
name just a few.

The journey around the south of the Eyre Peninsula will also provide the opportunity for personal wildlife interactions and swimming with a wide range of marine wildlife including tuna, dolphins, sea lions, and the Great White shark.

The voyage across the north of the Eyre Peninsula will provide you access to some of the most beautiful Australian outback scenery and wildlife.

Be sure to spend time exploring the Gawler Ranges and Lake Gairdner.

Then, follow the black ribbon of highway across the "treeless landscape" the quiet and endless horizon known as the Nullarbor Plain. Between May and October stop along the way to see the magnificent Southern Right Whales frolicking just off the coast as you observe from top of 60 metre high sheer limestone cliffs.

Crossing South Western Australia is one of Australia's iconic journeys, a drive that once finished, you'll want to do again and again.



## **Adelaide**

Adelaide is known as the city of food and wine. This is the place to enjoy the buzz, culture and convenience of a big city without big city frustrations.

## **Clare Valley**

A little less than two hours drive from Adelaide will bring you to the historic settlements of the Clare Valley. The locals often liken this South Australian wine region to Tuscany. Find out for yourself!

## Yorke Peninsula

Stunning coastal scenery, historic country towns and one of SA's best national parks are all on offer on Yorke Peninsula. It's the ideal escape if you're after rest and relaxation.

## Flinders Ranges and Outback

Marvel at the wonders of nature... ranges, gorges, salt lakes, opals and wildlife. A rich Aboriginal and European history abounds in this spectacular region.

## **Eyre Peninsula**

Over 2000kms of spectacular coastline, awesome national parks, amazing wildlife experiences, world class seafood and top local wines.



Planning your South Australian holiday can be as simple as making a phone call. The Adelaide Visitor Information Centre staff can help you with planning your tour, choices of accommodation, side trips and information on anything and everything to do with touring this surprising state.

Contact a consultant on 1300 655 276 - it's a local call from anywhere in Australia or visit www.southaustralia.com

SOUTH AUSTRALIA Town by town



## **Adelaide to Port Augusta**



Adelaide is the perfect place to start your adventure. With spacious boulevards and vibrant inner-city districts, sophisticated architecture and lush gardens, Adelaide is the perfect venue for all sorts of holiday activities—big or small.

Yorke Peninsula offers a great coastal holiday. The beaches of Yorke Peninsula are great for swimming, surfing, fishing or to enjoy a family picnic.

If you're after an authentic slice of country
Australia during your next holiday, look no further
than the Clare Valley. The Riesling Trail is a 25km
gentle sloping cycling and walking trail that runs
from Auburn to Clare.

The Wadlata Interpretive Centre at Port Augusta is a must see on your journey. It offers a range of fascinating hands-on displays of Aboriginal Dreaming, European settlement, regional geology, mining and more.


Phone 08 8641 9193 or toll free 1800 633 060

## Nuttbush Retreat - Pandurra Station



Pandurra Station, located 40km west of Port Augusta, has been owned by the Nutt family since 1895. They successfully run a sheep and cattle grazing enterprise and now offer various styles of accommodation. See advertisement.

For more information on these towns click here to visit: www.southaustralia.com



## **Iron Knob**



Iron Knob is synonymous with the early development of BHP (now OneSteel) and the birth of the Australian steel industry. Iron ore was discovered in Iron Knob in 1894.

- Mining Museum and Mine Lookout Tours.
- Gateway to the Gawler Ranges including Mt Ive Station.

## **Kimba**



Kimba was first seen by Europeans in 1839, when Edward John Eyre first travelled the area. See the Edward John Eyre Sculptures at White's Knob Lookout.

- Kimba and Gawler Ranges Historical Museum.
- The Big Galah.
- Conservation parks, reserves and walking trails.
- Gateway to the Gawler Ranges.

## **Wudinna**



Wudinna, with its relaxed outback feel and good general services is a perfect place for off-road enthusiasts to join a 4WD safari. The huge granite formations of Mount Wudinna and Turtle Rock are nearby.

- Granite sculpture: Australian Farmer. 8.5 metres high, weighing 130 tonnes.
- Cultural Centre.
- Gateway to the Gawler Ranges.
- Recreational reserves.
- Wudinna to Mount Wudinna walking/bicycle trail.

For more information on these towns click here to visit: www.exploreeyrepeninsula.com

## Minnipa



Ceduna



Minnipa is famed for its fauna and flora with 140 species of wild flowers.

- Granite rock formations (Pildappa, Tcharkulda and Yarwondutta).
- Guided tours of the Minnipa Agricultural Centre.
- Gateway to the Gawler Ranges.

Ceduna is the major commercial centre of the far west of Eyre Peninsula. The surrounding area offers unspoilt beauty, a spectacular coastline and a vast array of native fauna and flora. Activities include fishing, swimming, surfing and diving. The name Ceduna is a derivative of the Aboriginal word "Chedoona" meaning "resting place".

- Ceduna Aboriginal Arts & Culture Centre.
- Scenic flight tours.
- Boat charters, tours and fishing trips.
- Encounter Coastal Walking Trail to Pinky Point Lookout.
- Purchase scorecards for Nullarbor Links Golf Course.
- Ceduna School House National Trust Museum.
- Ceduna Oysterfest on the October long weekend every year.

Ceduna Visitor Information Centre.
Information, tours, accommodation and maps.
Phone 08 8625 3343 or toll free 1800 639 413.
www.cedunatourism.com.au

## **Penong**



Penong was named after a derivative of the Aboriginal word meaning "waterhole" and is a uniquely Australian skyline of wheat silos and windmills, known as "the town of 100 windmills".

- Windmills of Penong photo opportunity.
- Penong Woolshed Museum and Art Shop built in 1860 of locally quarried stone; it was one of the main outstations of the vast Yalata sheep run.

For more information on these towns click here to visit: www.exploreeyrepeninsula.com





## **Detour - Cactus Beach**



Cactus Beach is noted for its world famous surf and fishing. It's located 21kms south of Penong (camping only in defined areas, bring your own water).

## **Fowlers Bay**



To add a little variety to your journey call into the historic and scenic Fowlers Bay and make it your base or stopover for whale watching (May - October).

- Jetty fishing and surf fishing (Mexican Hat and Scott's Beach -4WD access).
- Whale watching boat tours (May-October).

## Nundroo



Find Nundroo on the western edge of South Australia's agricultural land.

- Old settler's cottages.
- Wilderness fishing on the Great Australian Bight due south (4WD).

## **Yalata**




- The unique highway sign "Look out for camels, wombats and kangaroos" makes for a great photo.
- Permits are required for camping and fishing on Yalata Aboriginal Land.

Phone 0407 832 297 or visit www.yalata.org.

For more information on these towns click here to visit: www.exploreeyrepeninsula.com

# SOUTH AUSTRALIA Town by town



## **Head Of Bight**



**Nullarbor** 



## **WA/SA Border Village**



The most spectacular land-based whale watching site in South Australia—or indeed, the world—is the Head of the Bight near Nullarbor with the largest congregation of Southern Right Whales in Australia. Visitors can follow a cliff-top boardwalk to viewing platforms from where the whales and their calves can be seen from June to October. The Head of the Bight Interpretive Centre tells of the whales' journey from the Antarctic each year. The harsh Nullarbor landscape belies the deeply woven story of its creation and thousands of years of occupation by indigenous Australians. Open year round.

The Nullarbor oasis is located 94km to the west of Yalata. You have now reached the treeless plain or "nullus arbor". Once part of the ocean floor, the Nullarbor is the world's biggest, flattest piece of limestone, covering an area of approximately 200,000 square kilometres and up to 300 metres thick.

- Nullarbor Wilderness Area Wilderness Protection Area Bunda Cliffs, blowholes, flora and fauna.
- Scenic flights July October (Nullarbor Roadhouse).
- Murrawijinie Caves, 15km north of Nullarbor Roadhouse.

- Border Village International Signpost and "Rooey II" statue.
- Wilson's Bluff Lookout.
- Plaque commemorating Edward John Eyre's Nullarbor crossing in 1840-41.
- Look for the dotted SA/WA border lines!

For more information on these towns click here to visit: www.exploreeyrepeninsula.com

There is a quarantine checkpoint at WA/SA Border Village for traffic entering Western Australia and at Ceduna for traffic entering South Australia.

Fruit, vegetables and certain plant material will be confiscated.

EYRE PENINSULA'S CULINARY ADVENTURE



The Eyre Peninsula boasts some of the most unique food and wine experiences in Australia.

Visitors can discover the region's culinary adventures in our latest guide.

Follow the renowned Eyre Peninsula Seafood Trail, the Butcher, Baker and Winemaker Trail, or be guided on where to purchase the freshest local produce in the region.

The Eyre Peninsula Culinary Adventure Guide puts you in the driver's seat, allowing you to decide on your participation level—from tasting local produce at one of our many restaurants to meeting the producer and gaining an indepth "product to plate" experience.

Welcome to the unique and sumptuous food bowl of Eyre Peninsula and enjoy your culinary adventure!

culinaryguide.exploreeyrepeninsula.com.au







# CHUCK A LEFTIE AT NORSEMAN, THEN WALK AUSTRALIA'S WHITEST BEACHES.









For further info or holiday bookings contact **Esperance Visitor Centre on 1300 664 455** or visit **www.visitesperance.com** 



EXPERIENCE EXTRAORDINARY WESTERN AUSTRALIA



# Chasing the Sun Golf Festival Ceduna to Kalgoorlie – Every April



Nullarbor Links, 'World's Longest Golf Course', is unique. This 18-hole par 73 golf course spans 1,365 kilometres with one hole in each participating town or roadhouse along the Eyre Highway from Ceduna in South Australia to Kalgoorlie in Western Australia. Each hole includes a synthetic green, tee and somewhat rugged outback-style natural terrain fairway. The course provides visitors with a quintessential Australian golfing experience that is unmatched anywhere else in the world.

"Chasing the Sun" Golf Festival has established itself as a brilliant Australian golfing experience, from the very first sip of champagne on Saturday morning at Ceduna, through to toasting the setting Sun in Kalgoorlie.

"Chasing the Sun" takes you on a drive to Australia's famous oyster beds in Ceduna, then down to Fowlers Bay for your first concert. Venture past the whales and the beautiful coastline at Nullarbor to arrive at the beaches of Eucla, you move on to the remains of Skylab at Balladonia and the working sheep station at Fraser Range.

Indigenous art and dance of the Ngadju people in Norseman will features strongly in your memories of these festivals.

Finally you head to Australia's gold capital Kalgoorlie. During the tournaments you will entertained along the way, ranging from Australian bush poets, comedians and musicians, adding to these already unique and memorable experiences.

For more information visit www.nullarborlinks.com

























Sea SA Getaways is your one stop shop for cruise\*/drive holidays to the Yorke and Eyre Peninsula, packaging accommodation, tours and experiences for every taste and budget. Why not call us now to see what we can customise to you.

\*please note ferry services will be re-commencing late 2015.

